# 2019 Amador County



Agricultural Crop



## Livestock Report

OFFICE OF

#### DEPARTMENT OF AGRICULTURE / WEIGHTS AND MEASURES



LOCATION: 12200-B AIRPORT ROAD, MARTELL, CA • PHONE (209) 223-6487 • FAX (209) 223-3312 MAIL: 12200-B AIRPORT ROAD, JACKSON, CA 95642-9527 • email: agriculture@amadorgov.org

September 22, 2020

Karen Ross, Secretary
California Department of Food and Agriculture
and
The Honorable Board of Supervisors
County of Amador

In accordance with the provisions of Section 2279 of the California Food and Agriculture Code, I am pleased to present Amador County's Annual Agricultural Crop and Livestock Report for 2019. The report represents estimated acreage, yield and gross value of agricultural products in Amador County.

The total gross production value for all agricultural commodities produced in 2019 was \$42,482,433. This is a 18.33% decrease from the previous year's production value of \$52,018,609. The decrease was primarily due to wine grapes at -12.77% and timber at -89.04%.

The figures contained in this report represent gross values of agricultural commodities and do not reflect production costs or net returns to growers. These production values only partially reflect the overall measure of the economic impact agriculture has on the local economy. Processing, transporting, marketing and other farm-related services significantly multiply the value agriculture has to Amador County.

I wish to express my appreciation to the agricultural producers, organizations and public agencies that have cooperated in providing data for this report. I would also like to express my sincere thanks to my staff, especially Barry Clark who compiled this report.

Respectfully submitted,

Agricultural Commissioner

Eric Mayberry

## AMADOR COUNTY BOARD OF SUPERVISORS

PATRICK CREW, CHAIRPERSON	DISTRICT 1
RICHARD FORSTER	DISTRICT 2
JEFF BROWN	DISTRICT 3
FRANK AXE	DISTRICT 4
BRIAN ONETO	DISTRICT 5

#### **DEPARTMENT OF AGRICULTURE**

### AGRICULTURAL COMMISSIONER SEALER OF WEIGHTS AND MEASURES

**ERIC MAYBERRY** 

#### **AGRICULTURAL AND STANDARDS INSPECTORS**

BARRY CLARK CASEY WRIGHT LAUREN GUASPARI

#### **ADMINISTRATIVE SECRETARY**

**ERICA MALASPINO** 



The cover photo is of freshly cut alfalfa grown in the Buena Vista area and was taken by Thomas Waters.

#### FRUIT AND NUT CROPS

	YEAR	HARVESTED ACRES	PROD. / ACRE	TOTAL UNITS	PRICE / UNIT	TOTAL VALUE
*WINE GRAPES	2019	4883	3.54	17,286	\$1,251	\$21,624,786
WINE GRAPES	2018	4906	3.71	18,201	\$1,362	\$24,789,762
WALNUTS	2019	218	1.75	382	\$1,480	\$565,360
WALNUTS	2018	228	1.50	342	\$900	\$307,800
**MISC	2019	10.0				\$115,118
IVIISC	2018	252.5				\$1,830,323
TOTALS	2019					\$22,305,264
TOTALS	2018					\$26,927,885

<sup>\*</sup> Weighted Average Determination \*\* Apples, Strawberry, Kiwis, Pomegranates



#### FIELD CROPS

T						
	YEAR	HARVESTED ACRES	PROD. / ACRE	TOTAL UNITS	PRICE/ UNIT	TOTAL VALUE
HAY,	2019	1195	6.50	7768	\$220	\$1,708,850
ALFALFA	2018	1320	8.00	10560	\$200	\$2,112,000
*HAY,	2019	1832				\$487,025
GRAIN	2018	1957				\$489,250
**HAY,	2019	303				\$78,670
OTHER	2018	162				\$44,601
PASTURE	2019	2350			\$100	\$235,000
IRRIGATED	2018	2350			\$100	\$235,000
PASTURE	2019	156801			\$25	\$3,920,025
& RANGE	2018	156801			\$25	\$3,920,025
***MISC.	2019	107				\$15,604
CROPS	2018	87				\$16,000
TOTALS	2019					\$6,445,174
TOTALS	2018					\$6,816,876

<sup>\*</sup> Wheat For/Fod, Oats For/Fod

<sup>\*\*\*</sup>Forage Hay/SLGEBarley, Vetch, Peas For/Fod \*\*\*\* Corn For/Fod, Sudan Grass

#### LIVESTOCK AND POULTRY

	YEAR	NUMBER OF HEAD	WEIGHT (CWT)	PRICE/ HEAD	TOTAL VALUE
**CATTLE &	2019	15100	98150	\$780	\$11,778,000
CALVES	2018	15100	98150	\$922	\$13,921,596
**HOGS &	2019	100	24000	\$130	\$13,000
PIGS	2018	90	21600	\$200	\$18,000
**SHEEP &	2019	2250	2700	\$205	\$461,250
LAMBS	2018	2450	2940	\$198	\$483,875
~ GOATS	2019	800		\$400	\$320,000
GOATS	2018	750		\$375	\$281,250
*MISC.	2019				\$427,850
WISC.	2018				\$414,050
TOTALS	2019				\$13,000,100
TOTALS	2018				\$15,118,771




Photo by Amador County Agricultural Department

1 Hoto by 7 tilliador County 7 tgiloditarar Bopartmont		
LIVESTOCK AND POULTRY PRODUCTS	YEAR	TOTAL VALUE
WOOL AND APIARY PRODUCTS	2019	\$43,350
	2018	\$18,620

#### MISCELLANEOUS

	YEAR	TOTAL VALUE
*FRESH VEGETABLES	2019	\$160,000
TRESTIVEDETABLES		
**NURSERY STOCK	2019	\$205,887
NURSERT STOCK		
TOTALS	2019	\$365,887
TOTALS		

<sup>\*</sup> Farmers Market

<sup>\*\*</sup>Includes Christmas Trees (2019)



Photo by Amador County Agricultural Department

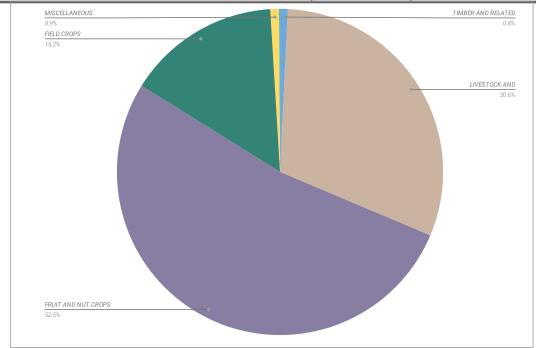
#### TIMBER AND RELATED PRODUCTS

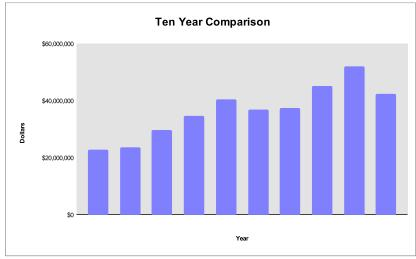
YEAR	HARVESTED BOARD FEET	TOTAL VALUE
2019	2,414	\$322,658
2018	12,793	\$2,943,940

STATISTICS			
TOTAL LAND AREA	363,500	acres	
WILLIAMSON ACT LAND	93,113	acres	
EL DORADO NATIONAL FOREST	78,079	acres	
BLM LAND	8,572	acres	
TIMBER PRESERVE LAND	28,021	acres	
PASTURE AND RANGELAND	156,801	acres	
LAND IN FARMS	*155187	acres	
FARMS IN COUNTY	*461		

<sup>\* 2012</sup> Census of Agriculture - County Data

RECAPITULATION			
	2018	2019	
TIMBER AND RELATED PRODUCTS	\$2,943,940	\$322,658	
LIVESTOCK AND POULTRY	\$15,118,771	\$13,000,100	
FRUIT AND NUT CROPS	\$26,927,885	\$22,305,264	
FIELD CROPS	\$6,816,876	\$6,445,174	
MISCELLANEOUS	\$192,517	\$365,887	
LIVESTOCK AND POULTRY PRODUCTS	\$18,620	\$43,350	
GRAND TOTAL	\$52,018,609	\$42,482,433	





2010	\$22,755,641
2011	\$22,755,641
2012	\$23,722,989
2013	\$29,777,623
2014	\$34,584,662
2015	\$40,393,020
2016	\$36,811,041
2017	\$37,474,860
2018	\$45,238,622
2019	\$42,482,433

SUSTAINABLE AGRICULTURAL REPORT					
	BIOLOGICAL CONTROL PROGRAMS				
PEST	AGENT/MECHANISM	PROGRAM			
KLAMATH WEED	KLAMATH WEED BEETLE	COUNTY WIDE			
ITALIAN THISTLE	SEEDHEAD WEEVIL	COUNTY WIDE			
PUNCTURE VINE	STEM & SEED WEEVIL	COUNTY WIDE			
ASH WHITE FLY	ENCARSIA WASP	COUNTY WIDE			
YELLOW STARTHISTLE	BANGASTERNUS ORIENTALIS	COUNTY WIDE			
YELLOW STARTHISTLE	EUSTENOPUS VILLOSUS	COUNTY WIDE			
YELLOW STARTHISTLE	LARINUS CURTUS WEEVIL	COUNTY WIDE			
YELLOW STARTHISTLE	YELLOW STARTHISTLE GALL FLY	COUNTY WIDE			

PEST PREVENTION ACTIVITIES				
PEST ERADICATION				
RUSSIAN KNAPWEED	HAND PULLED	COUNTY WIDE		
SPOTTED KNAPWEED	HAND PULLED	COUNTY WIDE		
PERENNIAL PEPPERWEED	HAND PULLED	COUNTY WIDE		
SKELETON WEED	HAND PULLED	COUNTY WIDE		

PEST EXCLUSION			
TYPE	SHIPMENTS INSPECTED	REJECTIONS	
TRUCKS	18	0	
GYPSY MOTH	1	0	
GLASSY-WINGED SHARPSHOOTER	65	0	

PEST DETECTION			
INSECT TRAPPING PROGRAM			
TYPE OF TRAP	NUMBER OF TRAPS		
GYPSY MOTH	150		
MEDITERRANEAN FRUIT FLY	16		
JAPANESE BEETLE	26		
ORIENTAL FRUIT FLY	11		
MELON FRUIT FLY	11		
LIGHT BROWN APPLE MOTH	16		
GLASSY-WINGED SHARPSHOOTER	23		
EUROPEAN GRAPEVINE MOTH	58		

CERTIFIED FARMERS MARKETS		
NUMBER OF MARKETS	NUMBER OF VENDORS	
2	33	

ORGANIC FARMING STATISTICS			
TYPE OF FARM	NUMBER OF FARMS		
WINE GRAPES	5		
OTHER	6		

For achived versions and/or to download an electronic version of this Report of Agriculture please visit www.amadorgov.org/cr