

Redistricting Advisory Committee Meeting Agenda - Wednesday May 19th at 6:00 pm

Tom Patten <tompatten@pattenranch.com>

Thu, May 13, 2021 at 11:32 AM

To: Heather Peek heek@amadorgov.org, KEITH SWEET kgsweet1@comcast.net, Wayne Garibaldi

<Wayne.Garibaldi@comcast.net>, Patti Fisher-Misuraca <reqstrikesback@hotmail.com>, Chester Schaufel

<cschaufel@hotmail.com>, Katya Anderson <katya.anderson77@gmail.com>, Stephanie Thompson

<thompson.mail@volcano.net>, andyerupts@volcano.net, baraccoplanner@comcast.net, Don Dowell

<sddowell@volcano.net>, Jennifer Burns <iburns@amadorgov.org>, "Jorgensen, Dana (SEN)"

<dana.jorgensen@sen.ca.gov>, robert enyeart@yahoo.com, hohohough@volcano.net, aeheissenbuttel@volcano.net, Chuck

Beatty < CBeatty@amadorgov.org>, Ruslan Bratan < rbratan@amadorgov.org>

Hello Heather,

Regarding "visualization", I followed up on your recommendation to speak with Ruslan about if and how we can utilize the "Hub" for this. He confirmed what I had discovered, that we can't manipulate it, so I'm curious how others may be doing their visualization process. I must be missing something, and apologies in advance if I have.

Please advise and many thanks.

Tom

Tom Patten

209-296-5354 Home

714-270-5255 Mobile

tompatten@pattenranch.com

[Quoted text hidden]



Redistricting Advisory Committee Meeting Agenda - Wednesday May 19th at 6:00 pm

Stephanie Thompson < thompson.mail@volcano.net>

Wed, May 19, 2021 at 9:56 AM

Reply-To: Stephanie Thompson <thompson.mail@volcano.net>

To: Heather Peek <hpeek@amadorgov.org>, KEITH SWEET <kgsweet1@comcast.net>, Wayne Garibaldi <Wayne.Garibaldi@comcast.net>, Patti Fisher-Misuraca <regstrikesback@hotmail.com>, Chester Schaufel <cschaufel@hotmail.com>, Katya Anderson <katya.anderson77@gmail.com>, andyerupts@volcano.net, baraccoplanner@comcast.net, Don Dowell <sddowell@volcano.net>, Jennifer Burns <jburns@amadorgov.org>, "Jorgensen, Dana (SEN)" <dana.jorgensen@sen.ca.gov>, robert enyeart@yahoo.com, hohohough@volcano.net, aeheissenbuttel@volcano.net, Chuck Beatty < CBeatty@amadorgov.org>, Ruslan Bratan < rbratan@amadorgov.org>, Tom Patten <tompatten@pattenranch.com>

Cc: Brian Oneto

 damadorgov.org>

Hi Tom,

I'm not sure if your question was answered. I'm willing to openly share with everyone what I did. Disclaimer: I'm new to this, and very open to suggestions & recommendations as well.

Link to my arcGIS Visualization map (only District 3): https://arcg.is/1CrKSf0

I registered for a free account with arcGIS

On the hub, I went to the Supervisorial Districts (2000 -Present) map. Scooted the storybar all the way to the left so I could only see the 2010 map

Left clicked on District 3

Right Clicked on District 3

On that menu, I combed through: Page Source; View Frame source; Inspect Element

I was trying to find any kind of hints to all the latitudes and longitudes (vs a specific point) so I could copy them and build my own .kml or .kmz file, upload to arcGIS Map and edit the boundaries (if needed).

Sadly, I couldn't locate coordinates or find a reference to the arcGIS map they used for District 3 on the Hub.

Plan B...

Until we acquire the census information, I roughly based my visualization off postal code 95666

I ran a search for all the street names associated to 95666

https://www.getpostalcodes.com/united-states/place-pioneer-ca005/

https://www.unitedstateszipcodes.org/95666/#stats

It was a little tedious.

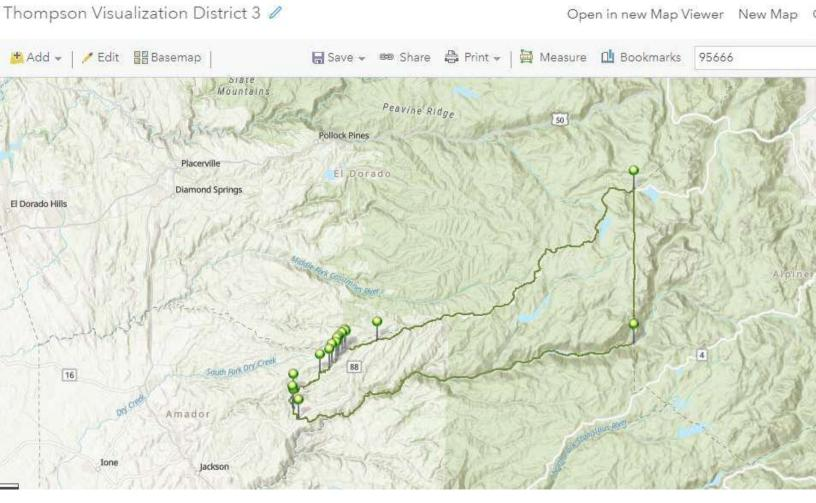
Edit tab: I dropped in Stickpins, named them their street name and cross street with the zip code, Used the Freehand Line tool to draw a visualization map.

I have attached a png, in case someone doesn't have an arcGIS account to access the link. You won't be able to see the fine details on the stick pins or street names without an arcGIS account.

Hope this Helps! -Stef

> On Thu May 13 2021 11:32:35 GMT-0700 (Pacific Daylight Time) Tom Patten <tompatten@pattenranch.com> wrote: ----- Original Message -----

[Quoted text hidden]





Follow-Up Questions to Wed 5/19 Redistricting Meeting

Stephanie Thompson <thompson.mail@volcano.net> Reply-To: Stephanie Thompson <thompson.mail@volcano.net> To: Heather Peek <hpeek@amadorgov.org>

Wed, May 19, 2021 at 9:54 PM

Hi Heather,

I seem to come up with more questions and ideas I'd like to share following the meeting. Is there any kind of bulletin board or open comment section for notes we could add to the hub?

I'm also ok with signing a waiver, stating anything I type in an email may be copied onto the hub or anywhere necessary to be publicly accessible.

I have a little experience writing surveys. I wanted to share this resource as a useful tool to help with the surveys on the Hub. It's a small book, 110 pages, called Survey Research: The Basics by Keith F Punch. In college, this was our textbook for a class, Quantitative Communication Research and Analysis. I am willing to loan this material freely with the Redistricting Committee. I want to be clear, I'm not trying to sell this, I have no relation or affiliation to the author.

"Qualitative surveys, usually asking open-ended questions, do not normally produce quantitative or numerical data. People respond with answers to these open-ended question in words, and researchers often proceed to analyze such responses without somehow transforming the words into numbers." My concern is how are the responses from the public going to be organized? What are we agreeing to label as the continuous, categorical, independent, and dependent variables? What are we trying to learn about the public? Is there a list of the known communities of interest?

Another useful tool: https://www.checkmarket.com/sample-size-calculator/#sample-size-calculator

If we use open-ended questions, we'll need a sample size of 2267 responses. With a response rate of 20% we'll be sending out 11,335 invitations to take our survey. Just something for the Redistricting Committee to think about, how we will measure 2267 potentially very different responses.

-Stef



Survey Sample Size, PNG



Features

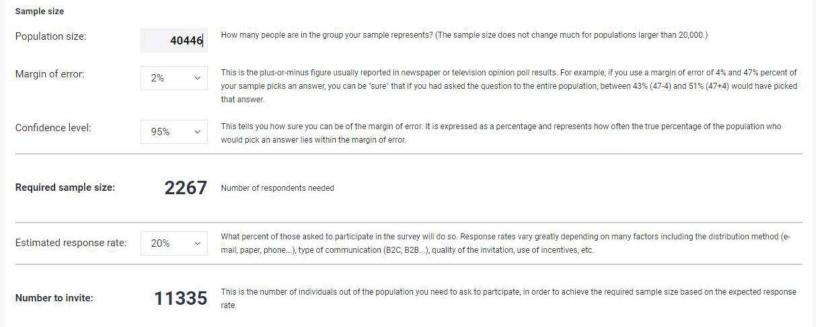
Services

Pricing

Resources ~

About us ~

Try it for free





Redistricting: Pine Grove Community of Interest

Gary Reinoehl < digshistory@volcano.net> To: Heather Peek <hpeek@amadorgov.org> Cc: Keith Sweet <kgsweet1@comcast.net>

Thu, May 27, 2021 at 8:05 AM

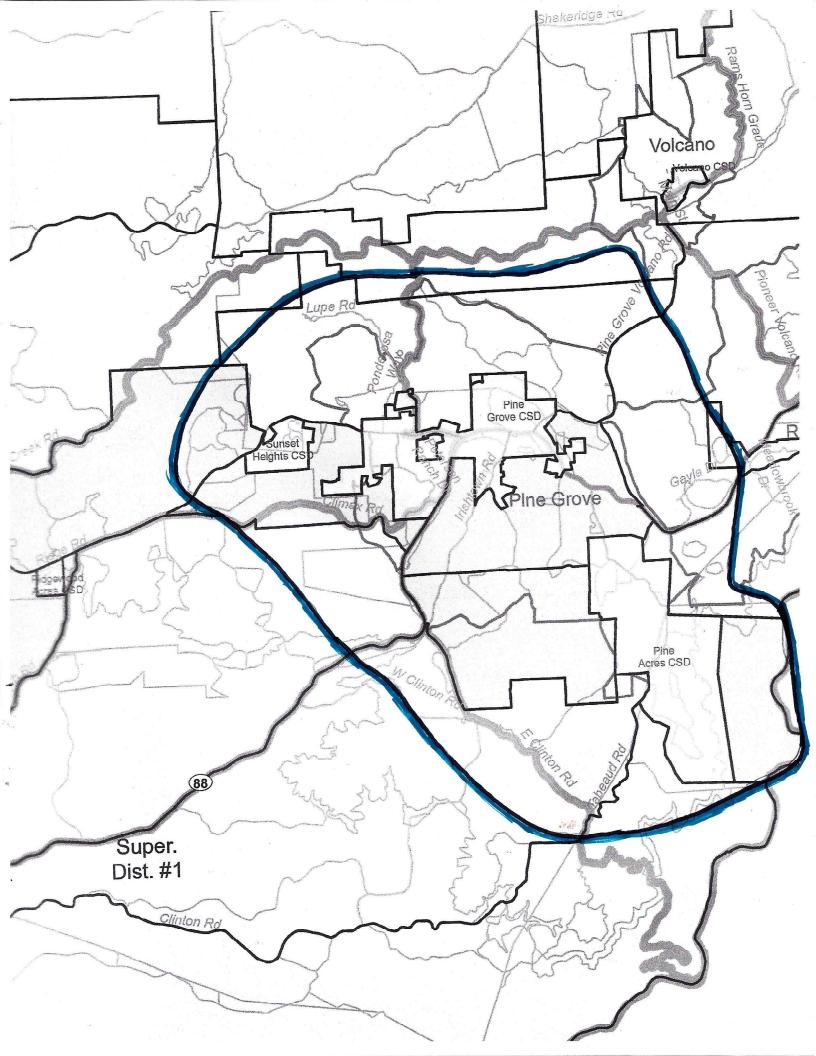
Heather-

A group of us thought it would be good to make a map of the area that we and others think is the boundary of the Pine Grove community (attached map). We started with Pine Grove as a community of interest because this community is divided among 4 Supervisors. We did not use roads as a dividing line since residents on both sides of a road probably feel they are in the same community. We hope this map will help during your deliberations.

Thank you,

Gary Reinoehl







Communities of Interest

Gary Reinoehl <digshistory@volcano.net>
To: Heather Peek <hpeek@amadorgov.org>
Co: Keith Sweet <kgsweet1@comcast.net>

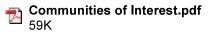
Tue, Jun 1, 2021 at 5:02 PM

Heather-

Since I have driven around most of this great county and I thought would make a list of communities that I know about. Adding to that I was trained as an anthropologist and understand community formation. I hope this list of Communities of Interest is helpful to the Advisory Committee. I also added some important links that connect people to communities; such as dead end roads, road associations, etc.

Thank you,

Gary Reinoehl



Communities of Interest

Amador City Red Corral

Amador Pines Units 2 & 5 Ridge Road Community

Amador Pines South River Pines

Buckhorn Running Gold

Buena Vista Sherwood Forest

Camanche North Shore Shenandoah Valley

Camanche Village Sierra Highlands

Carson Pass Pines Sierra Pines

Castle Oaks Sugar Pine Ridge

Clinton Surrey Junction

Drytown Upcountry

Fiddletown Upper Ridge Road Community

Gala Manor Volcano

Homestead Estates Wandering Hills South

Jackson Pines Wandering Hills North

Kirkwood Willow Creek Estates

Lockwood Woodland Road

Lower Ridge Road Community

Mace Meadows All dead end roads in the county as most

people on that road will feel like a

community.

Pine Acres

All communities with Road or Landowner

Pine Grove Associations

Pioneer All named developments

Pine Acres All CSD's

Rabb Park

Martell

Ranch House Estates



Documents for the Committee File

Jan Houghton <janhoughton5@gmail.com>

To: hpeek@amadorgov.org

Cc: Keith Sweet <kgsweet1@comcast.net>

Thu, Jun 3, 2021 at 9:13 AM

Heather--

At Keith's request I am attaching some files from the Concerned Citizens for Redistricting Amador, a group of mostly upcountry folks, that was formed before the creation of the Redistricting Committee. These docs can certainly be shared with the rest of the Committee. This group continues to be active advocating for Communities of Interest involvement and, in particular, for putting Pine Grove into one district instead of four.

--Jan



CC4RAmador-RedistrictingCommision.pdf 109K

Dear Supervisors,

We are very pleased to learn that the subject of redistricting is on your agenda today. We look forward to participating in the process.

Substantial redistricting has not taken place in Amador County for at least twenty years. Redistricting has become a priority for upcountry residents. Several upcountry communities of interest are split by district lines, most notably is the Pine Grove community split into four districts. The division of these communities of interest does not allow effective and fair representation.

With minimal outreach to the public, we shared our concerns about redistricting and have heard from over 100 people expressing their interest in learning more and participating in the process. We have attached the list of those who responded to us from the communities of Pine Grove, Amador Pines, Upper Ridge Road, Pine Acres, Volcano, Amador City and others.

In 2019, the Governor signed into law the Fair And Inclusive Redistricting for Municipalities And Political Subdivisions (FAIR MAPS) Act making changes in the redistricting procedures. We respectfully request that the board appoint an advisory redistricting commission (pursuant to Section 23002) and that at least one of our members be appointed to that commission.

Thank you members of the board. We look forward to working with you on the redistricting process.

Sincerely,
Concerned Citizens for Redistricting
CC4RAmador@gmail.com
Jan Houghton
Rebecca Brown
Gary Reinoehl
Andy Byrne

CONCERNED CITIZENS FOR REDISTRICTING

I love living in Pine Grove. The area is beautiful, and I have wonderful neighbors. I frequently have conversations with my friends and neighbors in the area, and often our conversations turn to local issues. When I ask if they know who their county supervisor is, many do not, nor do they even know which supervisorial district they live in. It is confusing because four of the county's five supervisors represent Pine Grove area residents: District 1 Supervisor Pat Crew of Jackson; District 3 Supervisor Jeff Brown of Buckhorn; District 4 Supervisor Frank Axe of Sutter Creek; and District 5 Supervisor Brian Oneto of Drytown. The only county supervisor who does not represent part of Pine Grove is District 2 Supervisor Richard Forster of Ione.

Amador County has a population of approximately 34,000 people (excluding 4,000 inmates in Mule Creek State Prison). Over 13,000 of those people reside upcountry (Pine Grove, Pioneer, Volcano, Kirkwood, and Fiddletown).

Pine Grove has a population of about 5,000 people. The General Plan designates Pine Grove as a Town Center and envisions it as a location for residential and commercial development. Unfortunately, splitting our community among four representatives thwarts Pine Grove residents' ability to be heard as a unified voice. Positive outcomes for our issues are minimized and may not be resolved since we are a minority in each of the districts whose supervisors represent us today.

As you know, the 2020 census has been completed, and the new population figures will be available to all counties on April 1, 2021. At that point, each county must evaluate whether population has changed in each of its five supervisorial districts, and each district must include equal numbers of residents to the extent possible.

For the upcoming redistricting process, we are advocating that the entire upcountry, and particularly Pine Grove, be incorporated into no more than 2 districts. We are looking for citizen support to ensure Pine Grove gets fair treatment as a community this time around. The whole of upcountry districting needs to be more equitable.

If you would be willing to back this effort, would you allow us to use your name in a list to be presented to the Board of Supervisors? We would also appreciate your sharing this information with others who may be interested in assisting with this process.

If you agree, please respond to this email, and thank you for your consideration. If you have any questions, please contact me.

CC4R Amador@gmail.com Jan Houghton 209-296-1207 Rebecca Brown 916-205-0326 Andy Byrne 510-289-6685 Gary Reinoehl 916-995-1731

Concerned Citizens for

Jennifer Allison Luisa Almeida

Allan & Tracy Ament

Benita Asher
Jon Baldwin
Carla Bowers
Lola Blevins
Dennis Brooks
Rebecca Brown
Larry & Jane Brown
Craig Burman

Lynda Burman Andy Byrne Caryl Callsen Sandra Campbell Marie Carter Steve Christensen Bill Condrashoff

Don & Sharon Dowell Debbie Dunn Tom Ellison Katherine Evatt

Kat Everitt Mara Feeney Robin Field

Larry & Sandy Gillett

Brian Gray Bob Hartman Cecil Hazzard

Sharon & Mike Hewitt

Bronwyn Hogan Jan Houghton

Russ & Zandra Howard

Lori Jagoda Jen Jobart Jerry Jolley

Tina & Mike Kerrigan

Elena Knox Tonya Kraft

Sue Lagomarasino

Glen & Marjorie Mason

Carole McNair Gerry Merritt Doreen Meyer Marilyn Meyer Kelley Mills

Redistricting Supporters

Pat Minyard Carolyn Mischer Lynn Morgan Meg Newell

Lynne Standard Nightengale

Carole Norman Jill North Sherry Pease Diana Peck Steve Petty

Herbert & Belva Plummer

Gary Reinoehl Susan Roland Ginger & Mike Rolf Gary & Dawn Schaaf John & Barbara Schuller

David Schupp

Leslie Voulware Schuup

Barbara Shultz
Bill & Patty Smiley
Melene Smith
Tom & Patti Stalder

Nancy Street

William & Stephanie Thompson

Jackie Vaughn Katherine Venturelli Brenda Waker Mel Welch Bobby Wurm

Benjamin, Jennifer, Isabella, Nash Wylie

Stephanie Young



RE: [Redistricting Amador 8] Redistricting Flyer and Survey Questions

	wensen, Dana Wed, Jun 9, 2021 at 11:26 AM Heather Peek hpeek@amadorgov.org
	you wanted to add an area to your present or future supervisor district, what geographic area or community do you el should be included and why?
	nink this question would help us understand what area citizens in different parts of the county feel is their mmunity of interest.
Da	na
Sei To:	om: Heather Peek <hpeek@amadorgov.org> nt: Wednesday, June 09, 2021 11:14 AM : Jorgensen, Dana bject: Re: [Redistricting Amador 8] Redistricting Flyer and Survey Questions</hpeek@amadorgov.org>
Ye	s! You can email us both or I can forward your email.
On	Wed, Jun 9, 2021 at 11:12 AM Jorgensen, Dana wrote:
1	Can I give a potential question for the survey to you? Or to Keith?
:	From: Heather Peek <hpeek@amadorgov.org> Sent: Wednesday, June 09, 2021 10:56 AM To: Redistricting Amador <redistrictingamador@amadorgov.org> Subject: [Redistricting Amador 8] Redistricting Flyer and Survey Questions</redistrictingamador@amadorgov.org></hpeek@amadorgov.org>
	Good morning,
ļ	Please find the attached flyer and survey questions.
	Thank you,

Heather Peek

Deputy Clerk of the Board

Amador County Board of Supervisors 810 Court Street Jackson, CA 95642 (209)223-6472 hpeek@amadorgov.org

You received this message because you are subscribed to the Google Groups "Redistricting Amador" group. To unsubscribe from this group and stop receiving emails from it, send an email to RedistrictingAmador+ unsubscribe@amadorgov.org.

Heather Peek

Deputy Clerk of the Board

Amador County Board of Supervisors 810 Court Street Jackson, CA 95642 (209)223-6472 hpeek@amadorgov.org